

Results of Radioactive Material Monitoring of Groundwater (Report No. 5)

Friday, December 16, 2013

Office of Groundwater and Ground Environment,

Soil Environment Division,

Environmental Management Bureau,

Ministry of the Environment Direct line: 03-5521-8309 Switchboard: 03-3581-3351

Director: Shinsuke Unisuga (ext. 6670)

Deputy Director: Kazuhisa Matsuda (ext. 6671) Deputy Director: Takahiro Yanagida (ext. 6672)

In accordance with the Comprehensive Radiation Monitoring Plan determined by the Monitoring Coordination Meeting of the national government, the Ministry of the Environment (MOE) is continuing to monitor radioactive materials in groundwater.

The analysis results of the measurement of activity concentrations in groundwater samples collected in Miyagi, Yamagata, Fukushima, Ibaraki, and Tochigi Prefectures are released here as Report No. 5 (for samples collected in Miyagi from October 7 to 26, in Yamagata from October 20 to November 15, in Fukushima from October 7 to November 22, in Ibaraki from October 18 to 31, and in Tochigi from October 19 to 31).

Outline of Results

Measurement of I-131, Cs-134, and Cs-137 was conducted at all predetermined locations (detection limit: 1 Bq/L).

(1) Miyagi Prefecture

I-131, Cs-134, and Cs-137 were not detectable at any of the 39 locations surveyed. (See Annex 1 for details.)

(2) Yamagata Prefecture

I-131, Cs-134, and Cs-137 were not detectable at any of the 41 locations surveyed. (See Annex 2 for details.)

(3) Fukushima Prefecture

I-131 was not detectable at any of the 271 locations surveyed. Regarding radioactive cesium, Cs-134 was detected at one location and Cs-137 was detected at two locations at the detection limit of 1 Bq/L (see Annex 3 for details).

(4) Ibaraki Prefecture

I-131, Cs-134, and Cs-137 were not detectable at any of the 44 locations surveyed. (See Annex 4 for details.)

(5) Tochigi Prefecture

I-131, Cs-134, and Cs-137 were not detectable at any of the 38 locations surveyed. (See Annex 5 for details.)

Radioactive iodine (I-131): 300 Bq/kg or more

Radioactive cesium (Cs-134 + Cs-137): 200 Bq/kg or more

^{*} Indices Relating to Limits on Food and Drink Ingestion (Drinking Water) ("Disaster Prevention Measures for Nuclear Facilities" (Nuclear Safety Commission of Japan))

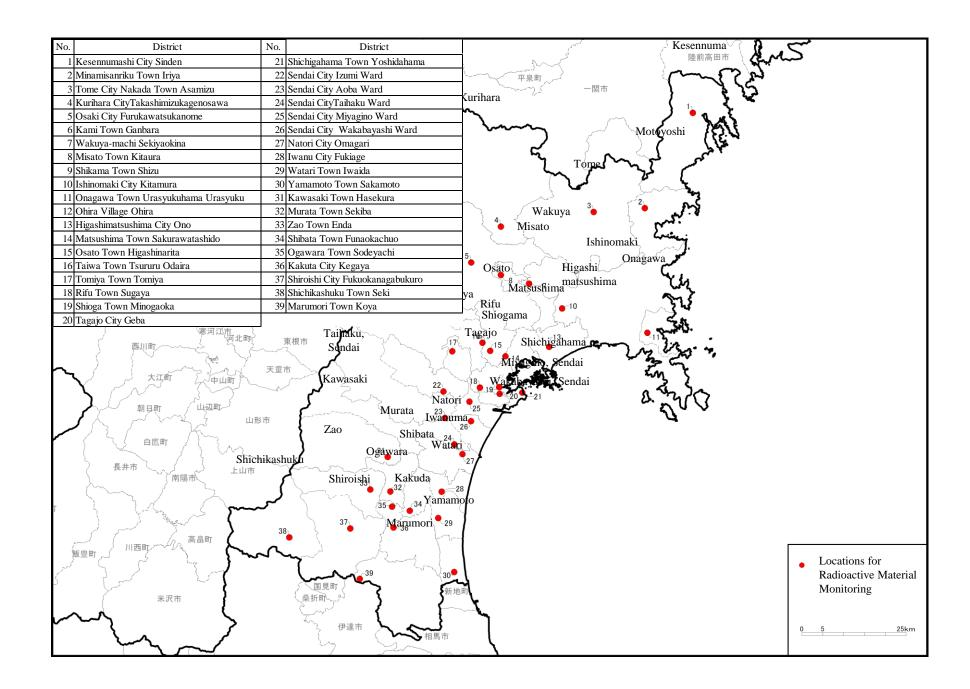
o Future Plans

MOE will continue to monitor activity concentrations in groundwater in Miyagi, Yamagata, Fukushima, Ibaraki, and Tochigi Prefectures, in coordination with the prefectural governments, municipalities, and other relevant organizations.

With regard to locations where radioactive cesium was detected (Okuma Town, Fukushima Prefecture), the detected level is not considered to directly cause any problems, but MOE will continue efforts to ascertain the status of possible pollution through such means as additional surveys, in cooperation with the Fukushima prefectural government, etc.

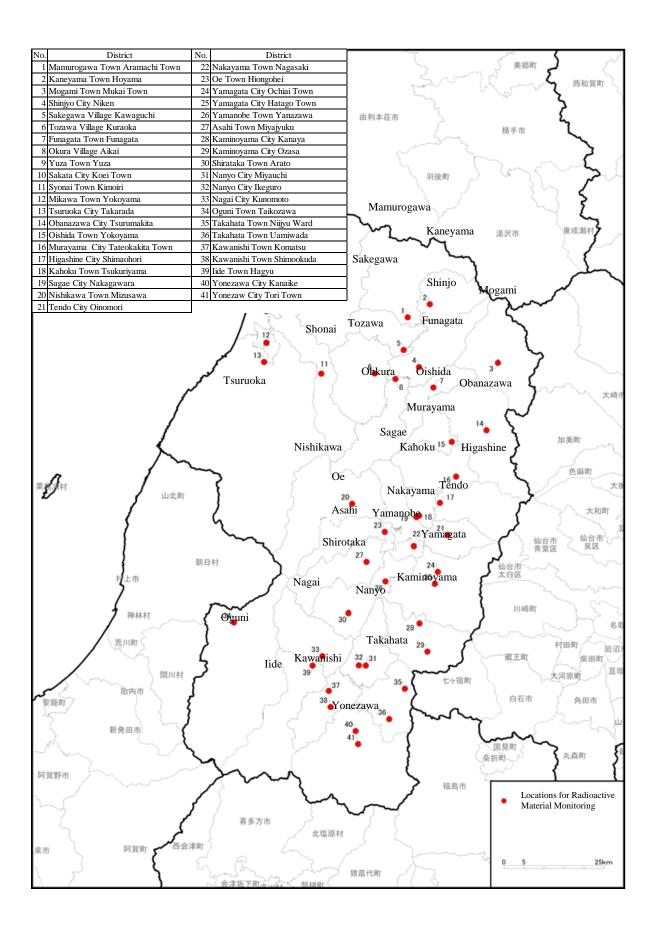
			Activity	concentration	(Bq/L)	
No.	District	Sampling Date	I-131	Cs	Remarks	
			1-131	Cs-134	Cs-137	
1	Kesennumashi City Sinden	2011/10/20	ND	ND	ND	
2	Minamisanriku Town Iriya	2011/10/20	ND	ND	ND	
3	Tome City Nakada Town Asamizu	2011/10/20	ND	ND	ND	
4	Kurihara CityTakashimizukagenosawa	2011/10/21	ND	ND	ND	
5	Osaki City Furukawatsukanome	2011/10/21	ND	ND	ND	
6	Kami Town Ganbara	2011/10/21	ND	ND	ND	
7	Wakuya-machi Sekiyaokina	2011/10/21	ND	ND	ND	
8	Misato Town Kitaura	2011/10/21	ND	ND	ND	
9	Shikama Town Shizu	2011/10/21	ND	ND	ND	
10	Ishinomaki City Kitamura	2011/10/19	ND	ND	ND	
11	Onagawa Town Urasyukuhama Urasyuku	2011/10/19	ND	ND	ND	
	Ohira Village Ohira	2011/10/25	ND	ND	ND	
13	Higashimatsushima City Ono	2011/10/19	ND	ND	ND	
14	Matsushima Town Sakurawatashido	2011/10/25	ND	ND	ND	
15	Osato Town Higashinarita	2011/10/25	ND	ND	ND	
16	Taiwa Town Tsururu Odaira	2011/10/25	ND	ND	ND	
17	Tomiya Town Tomiya	2011/10/25	ND	ND	ND	
18	Rifu Town Sugaya	2011/10/25	ND	ND	ND	
19	Shioga Town Minogaoka	2011/10/7	ND	ND	ND	
20	Tagajo City Geba	2011/10/7	ND	ND	ND	
21	Shichigahama Town Yoshidahama	2011/10/7	ND	ND	ND	
22	Sendai City Izumi Ward	2011/10/27	ND	ND	ND	
23	Sendai City Aoba Ward	2011/10/27	ND	ND	ND	
24	Sendai CityTaihaku Ward	2011/10/27	ND	ND	ND	
25	Sendai City Miyagino Ward	2011/10/27	ND	ND	ND	
26	Sendai City Wakabayashi Ward	2011/10/27	ND	ND	ND	
27	Natori City Omagari	2011/10/26	ND	ND	ND	
28	Iwanu City Fukiage	2011/10/26	ND	ND	ND	
29	Watari Town Iwaida	2011/10/26	ND	ND	ND	
30	Yamamoto Town Sakamoto	2011/10/26	ND	ND	ND	
31	Kawasaki Town Hasekura	2011/10/17	ND	ND	ND	
32	Murata Town Sekiba	2011/10/17	ND	ND	ND	
33	Zao Town Enda	2011/10/17	ND	ND	ND	
34	Shibata Town Funaokachuo	2011/10/18	ND	ND	ND	
35	Ogawara Town Sodeyachi	2011/10/18	ND	ND	ND	
36	Kakuta City Kegaya	2011/10/18	ND	ND	ND	
37	Shiroishi City Fukuokanagabukuro	2011/10/17	ND	ND	ND	
38	Shichikashuku Town Seki	2011/10/17	ND	ND	ND	
39	Marumori Town Koya	2011/10/24	ND	ND	ND	

^{*} When measured values were below the detection limit for radioactive concentrations in groundwater (1 Bq/L) adopted for this monitoring, they are indicated as "ND. (Map attached)



			Activi	ty concentration	(Bq/L)	Remarks
No.	District	Sampling Date	I 121	(Cs	
			I-131	Cs-134	Cs-137	
1	Mamurogawa Town Aramachi Town	2011/11/2	ND	ND	ND	
2	Kaneyama Town Hoyama	2011/10/28	ND	ND	ND	
3	Mogami Town Mukai Town	2011/11/1	ND	ND	ND	
4	Shinjyo City Niken	2011/10/28	ND	ND	ND	
5	Sakegawa Village Kawaguchi	2011/10/28	ND	ND	ND	
6	Tozawa Village Kuraoka	2011/10/31	ND	ND	ND	
7	Funagata Town Funagata	2011/10/28	ND	ND	ND	
8	Okura Village Aikai	2011/11/1	ND	ND	ND	
9	Yuza Town Yuza	2011/11/2	ND	ND	ND	
10	Sakata City Koei Town	2011/11/4	ND	ND	ND	
11	Syonai Town Kimoiri	2011/10/21	ND	ND	ND	
12	Mikawa Town Yokoyama	2011/10/29	ND	ND	ND	
13	Tsuruoka City Takarada	2011/11/4	ND	ND	ND	
14	Obanazawa City Tsurumakita	2011/11/15	ND	ND	ND	
15	Oishida Town Yokoyama	2011/10/28	ND	ND	ND	
16	Murayama City Tateokakita Town	2011/10/21	ND	ND	ND	
17	Higashine City Shimaohori	2011/10/28	ND	ND	ND	
18	Kahoku Town Tsukuriyama	2011/10/21	ND	ND	ND	
19	Sagae City Nakagawara	2011/11/2	ND	ND	ND	
20	Nishikawa Town Mizusawa	2011/11/4	ND	ND	ND	
21	Tendo City Oinomori	2011/10/28	ND	ND	ND	
22	Nakayama Town Nagasaki	2011/10/28	ND	ND	ND	
23	Oe Town Hiongohei	2011/11/2	ND	ND	ND	
24	Yamagata City Ochiai Town	2011/10/21	ND	ND	ND	
25	Yamagata City Hatago Town	2011/10/21	ND	ND	ND	
26	Yamanobe Town Yanazawa	2011/10/28	ND	ND	ND	
27	Asahi Town Miyajyuku	2011/11/4	ND	ND	ND	
28	Kaminoyama City Kanaya	2011/10/20	ND	ND	ND	
29	Kaminoyama City Ozasa	2011/10/20	ND	ND	ND	
30	Shirataka Town Arato	2011/10/28	ND	ND	ND	
31	Nanyo City Miyauchi	2011/10/28	ND	ND	ND	
32	Nanyo City Ikeguro	2011/10/28	ND	ND	ND	
33	Nagai City Kunomoto	2011/10/28	ND	ND	ND	
34	Oguni Town Taikozawa	2011/11/2	ND	ND	ND	
35	Takahata Town Niijyu Ward	2011/10/20	ND	ND	ND	
36	Takahata Town Uamiwada	2011/10/20	ND	ND	ND	
37	Kawanishi Town Komatsu	2011/11/2	ND	ND	ND	
38	Kawanishi Town Shimookuda	2011/11/2	ND	ND	ND	
39	Iide Town Hagyu	2011/11/2	ND	ND	ND	
40	Yonezawa City Kanaike	2011/10/20	ND	ND	ND	
41	Yonezaw City Tori Town	2011/10/20	ND	ND	ND	

^{*} When measured values were below the detection limit for radioactive concentrations in groundwater (1 Bq/L) adopted for this monitoring, they are indicated as "ND. (Map attached)



Result	s of Groundwater Monitoring [Fukushima Prefe	ecture]				(Attachment for details $3-1/6$)
			Activi	ty concentratio	n (Bq/L)	
No.	District	Sampling Date				Remarks
	The state of the s	2011/10/25	N.D.	Cs-134	Cs-137	
	Fukushima City Watari	2011/10/25	ND	ND	ND ND	
	Fukushima City Oguraji	2011/10/24	ND ND	ND	ND ND	
	Fukushima City Gonome	2011/10/24		ND		
	Fukushima City Tazawa	2011/10/25	ND	ND	ND	
	Fukushima City Minamisawamata	2011/10/24	ND	ND	ND	
	Fukushima City Onami	2011/10/25	ND	ND	ND ND	
	Fukushima City Okabe	2011/10/25	ND	ND		
	Fukushima City Motouchi	2011/10/25	ND	ND	ND	
	Fukushima City Senoue Town	2011/10/24	ND	ND	ND	
	Fukushima City Minamiyanome	2011/10/24	ND	ND	ND	
	Fukushima City Yagita	2011/10/24	ND	ND	ND ND	
	Fukushima City Kaminagura	2011/10/24	ND	ND		
13		2011/10/24	ND	ND	ND	
	Fukushima City Tatsugoyama	2011/10/25	ND	ND	ND	
	Fukushima City Iizaka Town	2011/10/24	ND	ND	ND	
	Fukushima City Matsukawa Town	2011/10/25	ND	ND	ND	
	Fukushima City Matsukawa Towni Sekiya	2011/10/25	ND	ND	ND	
	Fukushima City Shimotoriwata	2011/10/24	ND	ND	ND	
	Fukushima City Sasakino	2011/10/24	ND	ND	ND	
	Fukushima City Kaminodera	2011/10/24	ND	ND	ND	
	Fukushima City Iino Town Aoki	2011/10/25	ND	ND	ND	
	Nihonmatsu City Babadaira	2011/10/25	ND	ND	ND	
23	Nihonmatsu City Satsuki Town	2011/10/26	ND	ND	ND	
24	-	2011/10/26	ND	ND	ND	
25		2011/10/26	ND	ND	ND	
	Nihonmatsu City Obama	2011/10/26	ND	ND	ND	
	Nihonmatsu City Narita	2011/10/26	ND	ND	ND	
28	-	2011/10/26	ND	ND	ND	
	Nihonmatsu City Tosawa	2011/10/27	ND	ND	ND	
	Date City Hakozaki	2011/10/24	ND	ND	ND	
	Date City Yanagawa Town Yamafunyu	2011/10/20	ND	ND	ND	
	Date City Yanagawa Town Yamafunyu	2011/10/20	ND	ND	ND	
	Date City Yanagawa Town Shirane	2011/10/20	ND	ND	ND	
	Date City Yanagawa Town Shirane	2011/10/20	ND	ND	ND	
	Date City Yanagawa Town Mukougawara	2011/10/20	ND	ND	ND	
	Date City Hobara Town Tomizawa	2011/10/18	ND	ND	ND	
	Date City Hobara Town Tomizawa	2011/10/18	ND	ND	ND	
	Date City Hobara Town Tomizawa	2011/10/20	ND	ND	ND	
	Date City Hobara Town Tomizawa	2011/10/20	ND	ND	ND	
	Date City Hobara Town Tomizawa	2011/10/18	ND	ND	ND	
	Date City Hobara Town Tomizawa	2011/10/18	ND	ND	ND	
	Date City Hobara Town Tomizawa	2011/10/20	ND	ND	ND	
	Date City Hobara Town Tomizawa	2011/10/18	ND	ND	ND	
	Date City Hobara TownTokorozawa	2011/10/20	ND	ND	ND	
	Date City Hobara Town Takanarita	2011/10/18	ND	ND	ND	
	Date City Ryozen Town Kamioguni	2011/10/18	ND	ND	ND	
	Date City Ryozen Town Kamioguni	2011/10/18	ND	ND	ND	
48	, ,	2011/10/18	ND	ND	ND	
	Date City Ryozen Town Kamioguni	2011/10/18	ND	ND	ND	
50	Date City Ryozen Town Ishida	2011/10/19	ND	ND	ND	

⁵⁰ Date City Ryozen Town Ishida 2011/10/19 ND ND ND ND

* When measured values were below the detection limit for radioactive concentrations in groundwater (1 Bq/L) adopted for this monitoring, they are indicated as "ND."

			Activity concentration (B		n (Ba/L)	
No.	District	Sampling Date			Cs	Remarks
			I-131	Cs-134	Cs-137	
51	Date City Ryozen Town Ishida	2011/10/19	ND	ND	ND	
52	Date City Ryozen Town Ishida	2011/10/19	ND	ND	ND	
53	Date City Ryozen Town Ishida	2011/10/19	ND	ND	ND	
54	Date City Tsukidate Town Tsukidate	2011/10/19	ND	ND	ND	
55	Date City Tsukidate Town Tsukidate	2011/10/19	ND	ND	ND	
56	Date City Tsukidate Town Tsukidate	2011/10/19	ND	ND	ND	
57	Date City Tsukidate Town Tsukidate	2011/10/19	ND	ND	ND	
58	Date City Tsukidate Town Nunokawa	2011/10/19	ND	ND	ND	
59	Date City Tsukidate Town Nunokawa	2011/10/19	ND	ND	ND	
60	Motomiya City Motomiya	2011/10/25	ND	ND	ND	
61	Motomiya City Takagi	2011/10/25	ND	ND	ND	
62	Motomiya City Arai	2011/10/25	ND	ND	ND	
63	Motomiya City Niita	2011/10/25	ND	ND	ND	
64	Motomiya City Shiraiwa	2011/10/26	ND	ND	ND	
65	Motomiya City Inazawa	2011/10/26	ND	ND	ND	
66	Motomiya City Wada	2011/10/25	ND	ND	ND	
67	Motomiya City Nagaya	2011/10/27	ND	ND	ND	
68	Kori Town Oaza Kitahanda	2011/10/24	ND	ND	ND	
69	Kori Town Oaza Kamigori	2011/10/24	ND	ND	ND	
70	Kori Town Higashiosumi	2011/10/24	ND	ND	ND	
71	Kor Town Oaza Mansyoji	2011/10/24	ND	ND	ND	
72	Kunimi Town Oaza Fujita	2011/10/24	ND	ND	ND	
73	Kunimi Town Oaza Yamazaki	2011/10/24	ND	ND	ND	
74	Kawamata Town Yamakiya	2011/10/27	ND	ND	ND	Deliberate Evacuation Areas
75	Kawamata Town Yamakiya	2011/10/27	ND	ND	ND	Deliberate Evacuation Areas
76	Kawamata Town Kotsunagi	2011/10/27	ND	ND	ND	
77	Kawamata Town Kotsunagi	2011/10/27	ND	ND	ND	
78	Kawamata Town Kotsunagi	2011/10/27	ND	ND	ND	
79	Kawamata Town Kotsunagi	2011/10/27	ND	ND	ND	
80	Kawamata Town Kotsunagi	2011/10/27	ND	ND	ND	
81	Otama Village Oyama	2011/10/25	ND	ND	ND	
82	Otama Village Oyama	2011/10/25	ND	ND	ND	
83	Otama Village Oyama	2011/10/25	ND	ND	ND	
84	Otama Village Oyama	2011/10/25	ND	ND	ND	
85	Ootama Village Tamai	2011/10/25	ND	ND	ND	
86		2011/10/27	ND	ND	ND	
87	Koriyama City Tamura Town Tamogami	2011/10/27	ND	ND	ND	
88	Koriyama City Hiwada Town Hiwada	2011/10/27	ND	ND	ND	
	Koriyama City Nishita Town Oniuta	2011/10/27	ND	ND	ND	
90	Koriyama City Sakuta	2011/10/27	ND	ND	ND	
91	Koriyama City Tamura Town Moriyama	2011/10/27	ND	ND	ND	
92	Koriyama City Atami Town Ishimushiro	2011/10/27	ND	ND	ND	
93	Koriyama City Fukuyama Town Fukuhara	2011/10/27	ND	ND	ND	
	Koriyama City Kikuta Town Maetazawa	2011/10/27	ND	ND	ND	
		2011/10/28	ND	ND	ND	
96		2011/10/27	ND	ND	ND	
97	Koriyama City Otsuki Town	2011/10/28	ND	ND	ND	
	Koriyama City Konan Town Hamaji	2011/10/28	ND	ND	ND	
	Koriyama City Ose Town Tadano	2011/10/28	ND	ND	ND	
	Koriyama City Mihota Town Shimomoriya	2011/10/28	ND	ND	ND	

^{*} When measured values were below the detection limit for radioactive concentrations in groundwater (1 Bq/L) adopted for this monitoring, they are indicated as "ND."

			Activity concentratio		n (Bq/L)			
No.	District	Sampling Date	I-131	Cs		Remarks		
101	W. T. C. W. T. F.I	2011/10/28	ND	Cs-134 ND	Cs-137 ND			
101	Koriyama City Konan Town Fukura	2011/10/28	ND	ND ND	ND ND			
102	Sukagawa City Morijyuku	2011/10/24	ND ND	ND ND	ND ND			
	Sukagawa City Morijyuku	2011/10/24	ND	ND	ND ND			
104	Sukagawa City Namegawa		ND	ND ND	ND ND			
	Sukagawa City Iwabuchi	2011/10/24 2011/10/21			ND ND			
106 107	Sukagawa City Ogura Sukagawa City Tategaoka	2011/10/21	ND ND	ND ND	ND ND			
108	Sukagawa City Hokotuski	2011/10/17	ND	ND	ND			
109	Sukagawa City Konaka	2011/10/17	ND	ND	ND			
	Sukagawa City Hashirata	2011/10/17	ND	ND	ND			
	Sukagawa City Hatada	2011/10/17	ND	ND	ND			
	Tamura City Ogoe Town Magino	2011/10/20	ND	ND	ND			
	Tamura City Takine Town Sugaya	2011/10/20	ND	ND	ND			
	Tamura City Funehiki Town Funehiki	2011/10/19	ND	ND	ND			
115	Tamura City Takine Town Kanmata	2011/10/20	ND	ND	ND			
	Tamura City Takine Town Hirose	2011/10/20	ND	ND	ND			
117	Tamura City Ogoe Town Kami-ogoe	2011/10/19	ND	ND	ND			
118	Tamura City Ogoe Town Shimo-ogoe	2011/10/19	ND	ND	ND			
	Tamura City Miyakojii Town Iwaizawa	2011/10/18	ND	ND	ND	Former Emergency Evacuation Preparation Areas		
120	Tamura City Miyakojii Town Iwaizawa	2011/10/18	ND	ND	ND	Former Emergency Evacuation Preparation Areas		
121	Tamura City Miyakoji Town Furumichi	2011/10/18	ND	ND	ND	Former Emergency Evacuation Preparation Areas		
122	Tamura City Tokiwa Town Tokiwa	2011/10/18	ND	ND	ND			
123	Tamura City Tokiwa Town Tokiwa	2011/10/18	ND	ND	ND			
	Tamura City Tokiwa Town Nishimuki	2011/10/19	ND	ND	ND			
	Tamura City Funehiki Town Okura	2011/10/18	ND	ND	ND			
	Tamura City Funehiki Town Nakayama	2011/10/18	ND	ND	ND	Former Emergency Evacuation Preparation Areas		
	Kagamiishi Town Suwa Town	2011/10/21	ND	ND	ND			
	Kagamiishi Town Okanouchi	2011/10/24	ND	ND	ND			
	Kagamiishi Town Kagaminuma	2011/10/24	ND	ND	ND			
	Kagamiishi Town Narita	2011/10/21	ND	ND	ND			
	Kagamiishi Town Higashi Town	2011/10/21	ND	ND	ND			
	Tenei Village Oaza Iitoyo	2011/10/24	ND	ND	ND			
	Tenei Village Oaza Oosato	2011/10/17	ND	ND	ND			
	Tene Village Oaza Tarao	2011/10/17	ND	ND	ND			
	Ishikawa Town Yanomeda	2011/10/25	ND	ND	ND			
	Ishikawa Town Oaza Nakada	2011/10/25	ND	ND	ND			
	Tamakawa Village Oaza Tatsuzaki	2011/10/21	ND	ND	ND			
	Tamakawa Village Oaza Odaka	2011/10/21	ND	ND	ND			
	Tamakawa Village Oaza Naka	2011/10/21	ND	ND	ND			
	Tamakawa Village Oaza Yottsujishinden	2011/10/21	ND	ND	ND			
	Hirata Village Oaza Nagata	2011/10/25	ND	ND	ND			
		2011/10/25	ND	ND	ND			
143	Asakawa Town Oaza Minowa	2011/10/25	ND	ND	ND			
144	Asakawa Town Oaza Yamashiraishi	2011/10/26	ND	ND	ND			
	Furudono Town Oaza Takanuki	2011/10/25	ND	ND	ND			
	Furudono Town Oaza Yamakami	2011/10/25	ND	ND	ND			
147	Miharu Town Oaza Takanosu	2011/10/19	ND	ND	ND			
148	Miharu Town Kodaki	2011/10/19	ND	ND	ND			
149	Miharu Town Oaza Serigasawa	2011/10/19	ND	ND	ND			
150	Miharu Town Oaza Shimomougi	2011/10/19	ND	ND	ND			

^{*} When measured values were below the detection limit for radioactive concentrations in groundwater (1 Bq/L) adopted for this monitoring, they are indicated as "ND."

Result	esults of Groundwater Monitoring [Fukushima Prefecture] (Attachment for details 3-4/6)									
		Activity concentration (Bq/L)								
No.	District	Sampling Date			Cs	Remarks				
151	Ono Town Oaza Iitoyo	2011/10/20	ND	Cs-134 ND	Cs-137 ND					
	Ono Town Oaza Ononii-machi	2011/10/20	ND	ND ND	ND ND					
	Ono Town Oaza Ukigane	2011/10/20	ND	ND	ND					
	·	2011/10/20	ND	ND ND	ND ND					
154	Ono Town Oaza Ononii-machi Shirakawa City Aizu Town	2011/10/20	ND	ND ND	ND ND					
	-		ND ND	ND ND	ND ND					
	Shirakawa City Omotegonaimatsu	2011/10/27								
	Shirakawa City Higashi-Shimonodejima	2011/10/26	ND	ND	ND					
	Shirakawa City Taishinshimokoya	2011/10/26	ND ND	ND	ND ND					
159	Shirakawa City Taishin Shimoshinjyo	2011/10/26		ND						
	Nishigo Village Tsuryu	2011/10/26	ND	ND	ND					
161	Nishigou Village Habuto	2011/10/26	ND	ND	ND					
	Izumizaki Village Fumase	2011/10/26	ND	ND	ND					
	Nakajima Village Nametsu	2011/10/26	ND	ND	ND					
164	Yabuki Town Akebono Town	2011/10/26	ND	ND	ND					
	Tanagura Town Yamagiwa	2011/10/27	ND	ND	ND					
	Yamatsuri Town Houzaka	2011/10/27	ND	ND	ND					
	Hanawa Town Kawakami	2011/10/27	ND	ND	ND					
	Samegawa Village Akasaka Higashino	2011/10/27	ND	ND	ND					
169	Aizuwakamatsu City Naka Town	2011/10/26	ND	ND	ND					
	Aizuwakamatsu City Minato Town Harashinbashi	2011/10/26	ND	ND	ND					
171	Kitakata City Shiokawa Town Yoshioki	2011/10/27	ND	ND	ND					
172	Kitakata City Matsuyama Village Oiizaka	2011/10/27	ND	ND	ND					
173	Kitashiobara Village Sekiya	2011/10/27	ND	ND	ND					
174	Nishiaizu Town Nozawa	2011/10/27	ND	ND	ND					
175	Bandai Town Otani	2011/10/26	ND	ND	ND					
176	Inawashiro Town Yamagata	2011/10/26	ND	ND	ND					
177	Aizubange Town Tatenoshita	2011/10/27	ND	ND	ND					
178	Yukawa Village Hamazaki	2011/10/26	ND	ND	ND					
179	Yanaizu Town Hosohachi	2011/10/28	ND	ND	ND					
180	Mishima Town Kuwanohara	2011/10/28	ND	ND	ND					
181	Kaneyama Town Honna	2011/10/28	ND	ND	ND					
182	Showa Village Shimonakatsukawa	2011/10/28	ND	ND	ND					
183	Aizumisato Town Takadakou	2011/10/28	ND	ND	ND					
184	Shimogou Town Shionou	2011/10/28	ND	ND	ND					
185	Tadami TownTadami	2011/10/28	ND	ND	ND					
186	Minamiaizu Town Mizuhiki	2011/10/28	ND	ND	ND					
187	Soma City Higashitamano	2011/10/27	ND	ND	ND					
188	Soma City Tamano	2011/10/19	ND	ND	ND					
189	Soma City Yamakami	2011/10/19	ND	ND	ND					
190	Soma City Yamakami	2011/10/27	ND	ND	ND					
191	Soma City Tomizawa	2011/10/19	ND	ND	ND					
192	Soma City Shiinoki	2011/10/19	ND	ND	ND					
193	Minamisoma City Kashima Ward Jisabara	2011/10/27	ND	ND	ND					
194	Minamisoma City Kashima Ward Kamitochikubo	2011/10/27	ND	ND	ND					
195	Minamisoma City Haramachi Ward Okido	2011/10/19	ND	ND	ND	Former Emergency Evacuation Preparation Areas				
196	Minamisoma City Haramachi Ward Okido	2011/10/19	ND	ND	ND	Former Emergency Evacuation Preparation Areas				
	Minamisoma City Haramachi Ward Ishigami	2011/10/19	ND	ND	ND	Former Emergency Evacuation Preparation Areas				
	Minamisoma City Haramachi Ward Shidazawa	2011/10/19	ND	ND	ND	Former Emergency Evacuation Preparation Areas				
199		2011/10/27	ND	ND	ND	Former Emergency Evacuation Preparation Areas				
200	Minamisoma City Haramachi Ward Ota	2011/10/27	ND	ND	ND	Former Emergency Evacuation Preparation Areas				

²⁰⁰ Minamisoma City Haramachi Ward Ota 2011/10/27 ND ND ND Former Emergency Evacuation Preparation Areas *When measured values were below the detection limit for radioactive concentrations in groundwater (1 Bq/L) adopted for this monitoring, they are indicated as "ND."

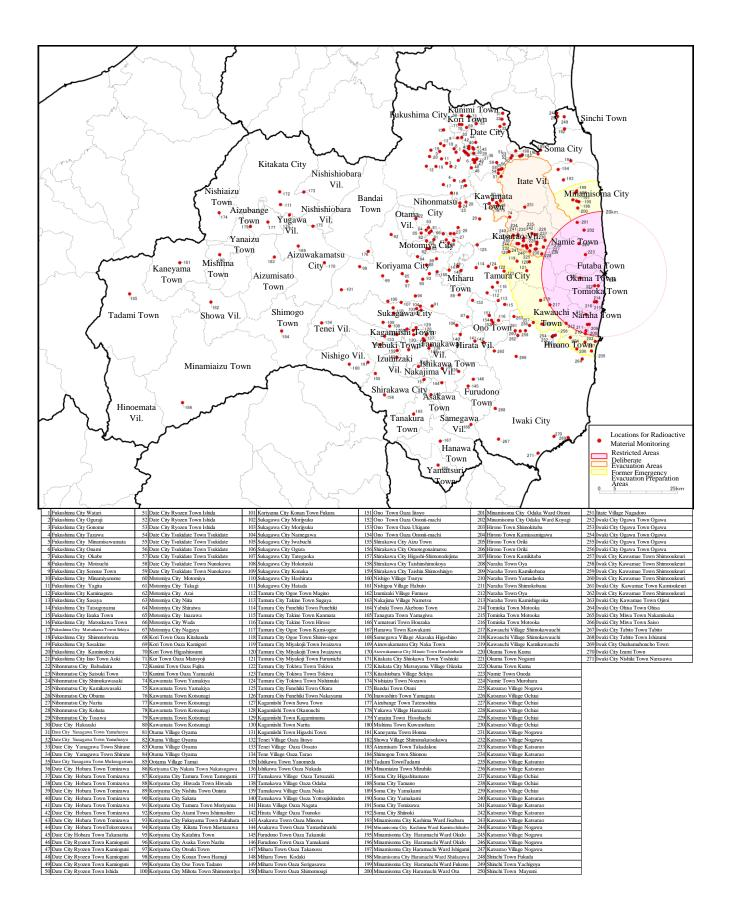
	s of Groundwater Monitoring [Fukushima Pr	1 1	A411		- (D-/I)	(Attachment for details 3 – 5,		
No.	lo. District	Sampling Date	Activity concentration (Bq/L)			Remarks		
140.	District	Sampling Date	I-131	Cs-134 Cs-137				
201	Minamisoma City Odaka Ward Otomi	2011/11/7	ND	ND	ND	Restricted Areas		
202	Minamisoma City Odaka Ward Koyagi	2011/11/7	ND	ND	ND	Restricted Areas		
203	Hirono Town Shimokitaba	2011/11/18	ND	ND	ND	Former Emergency Evacuation Preparation Areas		
204	Hirono Town Kamiasamigawa	2011/11/18	ND	ND	ND	Former Emergency Evacuation Preparation Areas		
205	Hirono Town Oriki	2011/11/18	ND	ND	ND	Former Emergency Evacuation Preparation Areas		
206	Hirono Town Oriki	2011/11/18	ND	ND	ND	Former Emergency Evacuation Preparation Areas		
207	Hirono Town Kamikitaba	2011/11/18	ND	ND	ND	Former Emergency Evacuation Preparation Areas		
208	Naraha Town Oya	2011/11/4	ND	ND	ND	Restricted Areas		
09-1	Naraha Town Kamikobana	2011/11/4	ND	ND	ND	Restricted Areas: Collected water samples at two points at the same location		
09-2	Naraha Town Kamikobana	2011/11/4	ND	ND	ND	Restricted Areas: Collected water samples at two points at the same location		
210	Naraha Town Yamadaoka	2011/11/4	ND	ND	ND	Restricted Areas		
211	Naraha Town Shimokobana	2011/11/4	ND	ND	ND	Restricted Areas		
212	Naraha Town Oya	2011/11/4	ND	ND	ND	Restricted Areas		
213	Naraha Town Kamishigeoka	2011/11/4	ND	ND	ND	Restricted Areas		
214	Tomioka Town Motooka	2011/11/2	ND	ND	ND	Restricted Areas		
215	Tomioka Town Motooka	2011/11/2	ND	ND	ND	Restricted Areas		
216		2011/11/2	ND	ND	ND	Restricted Areas		
217	Kawauchi Village Shimokawauchi	2011/11/2	ND	ND	ND ND	Former Emergency Evacuation Preparation Areas		
217		2011/11/17	ND	ND ND	ND ND			
218 19-1	Kawauchi Village Shimokawauchi Kawauchi Village Kamikawauchi	2011/11/17	ND	ND ND	ND ND	Former Emergency Evacuation Preparation Areas		
19-1 19-2		2011/11/17	ND	ND ND	ND ND	Former Emergency Evacuation Preparation Areas: Collected water samples at two points at the same Former Emergency Evacuation Preparation Areas: Collected water samples at two points at the same		
220		2011/11/17	ND	1	1	Restricted Areas		
221	Okuma Town Nogami	2011/11/7	ND	ND	ND	Restricted Areas		
222	Okuma Town Kuma	2011/11/7	ND	ND	1	Restricted Areas		
223	Namie Town Onoda	2011/11/2	ND	ND	ND	Restricted Areas		
224	Namie Town Murohara	2011/11/2	ND	ND	ND	Restricted Areas		
225	Katsurao Village Nogawa	2011/11/22	ND	ND	ND	Deliberate Evacuation Areas		
_	Katsurao Village Ochiai	2011/11/22	ND	ND	ND	Deliberate Evacuation Areas		
227	·	2011/11/22	ND	ND	ND			
	Katsurao Village Ochiai	_				Deliberate Evacuation Areas		
	Katsurao Village Ochiai	2011/11/22	ND	ND	ND	Restricted Areas		
	Katsurao Village Ochiai	2011/11/22	ND	ND	ND	Deliberate Evacuation Areas		
	Katsurao Village Ochiai	2011/11/22	ND	ND	ND	Deliberate Evacuation Areas		
231	Katsurao Village Nogawa	2011/11/22	ND	ND	ND	Deliberate Evacuation Areas		
	Katsurao Village Nogawa	2011/11/22	ND	ND	ND	Deliberate Evacuation Areas		
233		2011/11/22	ND	ND	ND	Deliberate Evacuation Areas		
	Katsurao Village Katsurao	2011/11/22	ND	ND	ND	Deliberate Evacuation Areas		
	Katsurao Village Katsurao	2011/11/22	ND	ND	ND	Deliberate Evacuation Areas		
236	Katsurao Village Katsurao	2011/11/22	ND	ND	ND	Deliberate Evacuation Areas		
237	Katsurao Village Ochiai	2011/11/7	ND	ND	ND	Deliberate Evacuation Areas		
238	Katsurao Village Ochiai	2011/11/7	ND	ND	ND	Deliberate Evacuation Areas		
239	Katsurao Village Ochiai	2011/11/7	ND	ND	ND	Deliberate Evacuation Areas		
240	Katsurao Village Katsurao	2011/11/7	ND	ND	ND	Deliberate Evacuation Areas		
241	*	2011/11/7	ND	ND	ND	Deliberate Evacuation Areas		
242	Katsurao Village Katsurao	2011/11/7	ND	ND	ND	Deliberate Evacuation Areas		
243	Katsurao Village Katsurao	2011/11/7	ND	ND	ND	Deliberate Evacuation Areas		
_	Katsurao Village Nogawa	2011/11/7	ND	ND	ND	Deliberate Evacuation Areas		
	Katsurao Village Nogawa	2011/11/7	ND	ND	ND	Deliberate Evacuation Areas		

²⁴⁴ Ratsurao Village Nogawa 2011/11/7 ND ND ND Deliberate Evacuation Areas

* When measured values were below the detection limit for radioactive concentrations in groundwater (1 Bq/L) adopted for this monitoring, they are indicated as "ND."

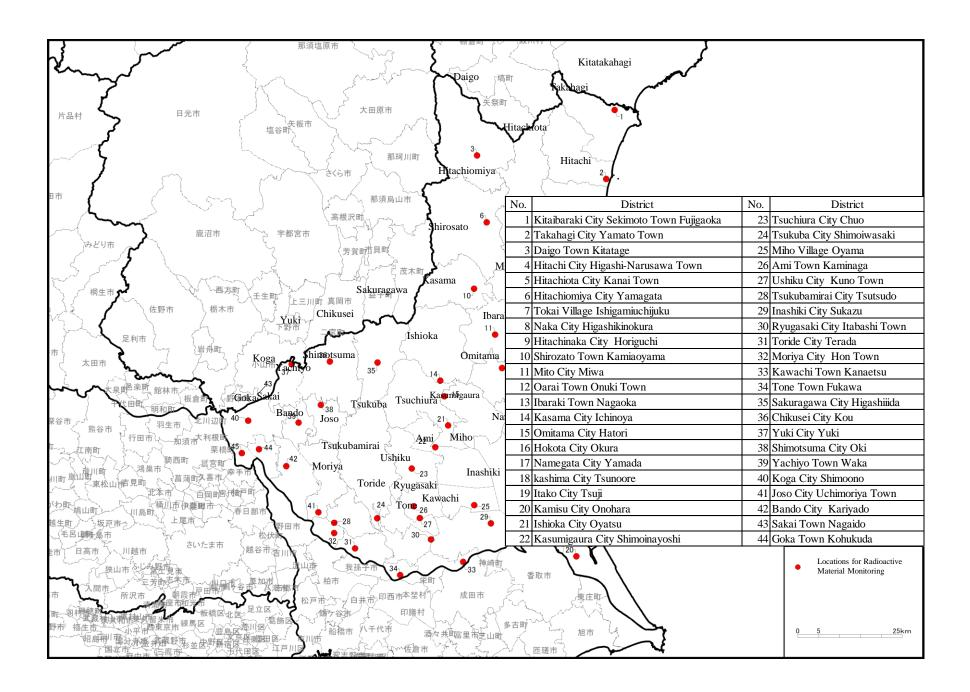
			Activi	ty concentratio	n (Bq/L)	
No.	District	Sampling Date	I-131 Cs			Remarks
			1-131	Cs-134	Cs-137	
246	Katsurao Village Nogawa	2011/11/7	ND	ND	ND	Deliberate Evacuation Areas
247	Katsurao Village Nogawa	2011/11/7	ND	ND	ND	Deliberate Evacuation Areas
248	Shinchi Town Fukuda	2011/11/7	ND	ND	ND	
249	Shinchi Town Yachigoya	2011/11/7	ND	ND	ND	
250	Shinchi Town Mayumi	2011/11/7	ND	ND	ND	
251	Iitate Village Nagadoro	2011/10/27	ND	ND	ND	Deliberate Evacuation Areas
252	Iwaki City Ogawa Town Ogawa	2011/10/25	ND	ND	ND	
253	Iwaki City Ogawa Town Ogawa	2011/10/25	ND	ND	ND	
254	Iwaki City Ogawa Town Ogawa	2011/10/25	ND	ND	ND	
255	Iwaki City Ogawa Town Ogawa	2011/10/25	ND	ND	ND	
256	Iwaki City Ogawa Town Ogawa	2011/10/25	ND	ND	ND	
257	Iwak City Kawamae Town Shimooukeuri	2011/10/26	ND	ND	ND	
258	Iwak City Kawamae Town Shimooukeuri	2011/10/26	ND	ND	ND	
259	Iwak City Kawamae Town Shimooukeuri	2011/10/26	ND	ND	ND	
260	Iwak City Kawamae Town Shimooukeuri	2011/10/26	ND	ND	ND	
261	Iwaki City Kawamae Town Kamioukeuri	2011/10/26	ND	ND	ND	
262	Iwak City Kawamae Town Shimooukeuri	2011/10/26	ND	ND	ND	
263	Iwaki City Kawamae Town Ojiroi	2011/10/26	ND	ND	ND	
264	Iwaki City Ohisa Town Ohisa	2011/10/25	ND	ND	ND	
265	Iwaki City Miwa Town Nakamisaka	2011/10/7	ND	ND	ND	
266	Iwaki City Miwa Town Saiso	2011/10/7	ND	ND	ND	
267	Iwaki City Tabito Town Tabito	2011/10/27	ND	ND	ND	
268	Iwaki City Tabito Town Ishizumi	2011/10/27	ND	ND	ND	
269	Iwak City Onahamahoncho Town	2011/10/7	ND	ND	ND	
270	Iwaki City Izumi Town	2011/10/27	ND	ND	ND	
271	Iwaki City Nishiki Town Narusawa	2011/10/27	ND	ND	ND	

^{*} When measured values were below the detection limit for radioactive concentrations in groundwater (1 Bq/L) adopted for this monitoring, they are indicated as "ND." (Map attached)



		Activity	concentration	(Ba/L)			
No.	District	Sampling Date	11011111		Cs	Remarks	
110.	District	Sumping Dute	I-131	Cs-134	Cs-137	- Territarias	
1	Kitaibaraki City Sekimoto Town Fujigaoka	2011/10/27	ND	ND	ND		
	Takahagi City Yamato Town	2011/10/27	ND	ND	ND		
	Daigo Town Kitatage	2011/10/21	ND	ND	ND		
	Hitachi City Higashi-Narusawa Town	2011/10/21	ND	ND	ND		
	Hitachiota City Kanai Town	2011/10/27	ND	ND	ND ND		
	•	2011/10/21	ND	ND ND	ND ND		
	Hitachiomiya City Yamagata Tokai Village Ishigamiuchijuku	2011/10/21	ND ND	ND ND	ND ND		
	Naka City Higashikinokura			+			
	,	2011/10/20	ND	ND	ND		
	Hitachinaka City Horiguchi	2011/10/31	ND	ND	ND		
	Shirozato Town Kamiaoyama	2011/10/21	ND	ND	ND		
	Mito City Miwa	2011/10/20	ND	ND	ND		
	Oarai Town Onuki Town	2011/10/20	ND	ND	ND		
	Ibaraki Town Nagaoka	2011/10/20	ND	ND	ND		
	Kasama City Ichinoya	2011/10/20	ND	ND	ND		
	Omitama City Hatori	2011/10/26	ND	ND	ND		
	Hokota City Okura	2011/10/24	ND	ND	ND		
	Namegata City Yamada	2011/10/24	ND	ND	ND		
	kashima City Tsunoore	2011/10/24	ND	ND	ND		
19	Itako City Tsuji	2011/10/24	ND	ND	ND		
20	Kamisu City Onohara	2011/10/24	ND	ND	ND		
21	Ishioka City Oyatsu	2011/10/20	ND	ND	ND		
22	Kasumigaura City Shimoinayoshi	2011/10/20	ND	ND	ND		
23	Tsuchiura City Chuo	2011/10/31	ND	ND	ND		
24	Tsukuba City Shimoiwasaki	2011/10/18	ND	ND	ND		
25	Miho Village Oyama	2011/10/31	ND	ND	ND		
26	Ami Town Kaminaga	2011/10/26	ND	ND	ND		
27	Ushiku City Kuno Town	2011/10/18	ND	ND	ND		
28	Tsukubamirai City Tsutsudo	2011/10/18	ND	ND	ND		
29	Inashiki City Sukazu	2011/10/24	ND	ND	ND		
30	Ryugasaki City Itabashi Town	2011/10/18	ND	ND	ND		
	Toride City Terada	2011/10/31	ND	ND	ND		
	Moriya City Hon Town	2011/10/18	ND	ND	ND		
	Kawachi Town Kanaetsu	2011/10/24	ND	ND	ND		
	Tone Town Fukawa	2011/10/18	ND	ND	ND		
	Sakuragawa City Higashiiida	2011/10/31	ND	ND	ND		
	Chikusei City Kou	2011/10/31	ND	ND	ND		
	Yuki City Yuki	2011/10/21	ND	ND	ND		
	Shimotsuma City Oki	2011/10/21	ND	ND	ND		
	Yachiyo Town Waka	2011/10/21	ND	ND	ND		
	Koga City Shimoono	2011/10/21	ND	ND	ND		
	Joso City Uchimoriya Town	2011/10/21	ND	ND	ND ND		
					1		
	Bando City Kariyado	2011/10/26	ND	ND	ND	Collected water complex at true with a the con-	
	Sakai Town Nagaido	2011/10/21	ND	ND	ND	Collected water samples at two points at the same location	
	Sakai Town Nagaido	2011/10/21	ND	ND	ND	Collected water samples at two points at the same location	
44	Goka Town Kohukuda	2011/10/26	ND	ND	ND		

^{*}When measured values were below the detection limit for radioactive concentrations in groundwater (1 Bq/L) adopted for this monitoring, they are indicated as "ND." (Map attached)



			Activity	Activity concentration (Bq/L)					
No.	District	Sampling Date		C	L's	Remarks			
			I-131	Cs-134	Cs-137				
1	Nasu Town Yokoka	2011/10/26	ND	ND	ND				
2	Nasu Town Takakuko	2011/10/26	ND	ND	ND				
3	Nasu Town Terakotsu	2011/10/26	ND	ND	ND				
4	Nasu Town Terakotsu	2011/10/26	ND	ND	ND				
5	Nasu Town Azusa	2011/10/26	ND	ND	ND				
6	Nasu Town Owasu	2011/10/26	ND	ND	ND				
7	Nasushiobara City Sakitama	2011/10/28	ND	ND	ND				
8	Nasushiobara City Shimotano	2011/10/28	ND	ND	ND				
9	Nasushiobara City Sasanuma	2011/10/28	ND	ND	ND				
10	Nasushiobara City Nabekake	2011/10/28	ND	ND	ND				
11	Nasushiobara City Numanotawa	2011/10/28	ND	ND	ND				
12	Nasushiobara City Nishimishima	2011/10/28	ND	ND	ND				
13	Otawara City Nakanouchi	2011/10/27	ND	ND	ND				
14	Otawara City Kawakami	2011/10/27	ND	ND	ND				
15	Nakagawa Town Oyamada Kamigo	2011/10/27	ND	ND	ND				
16	Nasukarasuyama City Shimokawai	2011/10/27	ND	ND	ND				
17	Nikko City Kobyaku	2011/10/22	ND	ND	ND				
18	Shioya Town Iioka	2011/10/28	ND	ND	ND				
19	Yaita City Honcho Town	2011/10/27	ND	ND	ND				
20	Sakura City Hakomono Shinden	2011/10/27	ND	ND	ND				
21	Takanezawa Town Hanaoka	2011/10/19	ND	ND	ND				
22	Kanuma City Kusagyu	2011/10/24	ND	ND	ND				
23	Haga Town Yonou	2011/10/19	ND	ND	ND				
24	Ichikai Town Ichihana	2011/10/19	ND	ND	ND				
25	Motegi Town Iino	2011/10/21	ND	ND	ND				
26	Mashiko Town Kitanaka	2011/10/19	ND	ND	ND				
27	Moka City Aramachi Town	2011/10/26	ND	ND	ND				
28	Utsunomiya City Yanaze Town	2011/10/27	ND	ND	ND				
29	kaminokawa Town Sakanoue	2011/10/19	ND	ND	ND				
30	Shimotsuke City Koganei	2011/10/21	ND	ND	ND				
31	Mibu Town Mibukou	2011/10/21	ND	ND	ND				
32	Oyama City Higashi-shimada	2011/10/31	ND	ND	ND				
33	Nogino Town Tomonuma	2011/10/31	ND	ND	ND				
34	Tochigi City Nishitaka Town Manago	2011/10/24	ND	ND	ND				
35	Tochigi City Umenozawa Town	2011/10/24	ND	ND	ND				
36	Sano City Murakami Town	2011/10/24	ND	ND	ND				
37	Iwahune Town Shizuka	2011/10/24	ND	ND	ND				
38	Ashikaga City Sugeta Town	2011/10/24	ND	ND	ND				

^{*} When measured values were below the detection limit for radioactive concentrations in groundwater (1 Bq/L) adopted for this monitoring, they are indicated as "ND. (Map attached)

